Appendix 2 Draft Audit of Services and Facilities by Settlement

Introduction

The following profiles provide a summary of the services and facilities identified within and nearby settlement boundaries for West Berkshire, to help assess the sustainability of these settlements. This excludes Newbury, Thatcham and the present Eastern Urban Area (Calcot, Purley and Tilehurst) as these settlements are known to have a wide range of services and facilities and therefore will continue to act as the District's urban areas.

Services or facilities within 1km radius of a given settlement will be included in assessment except for accessibility to a railway station and employment area opportunities which have adopted a 2km search radius. For the purposes of this audit, measurements were taken from the centre of settlements.

Aldermaston

Key Services:

School – Aldermaston Church of England Primary School. Village / community hall – Aldermaston Parish Hall, The St.

Other services:

Convenience store - Aldermaston Stores, Fisherman's Ln. [Extended hours] Rosebourne Farm shop, Basingstoke Rd.

Public house - The Hind's Head, Wasing Ln.

The Old Mill, Station Rd (pedestrian access limited to A340).

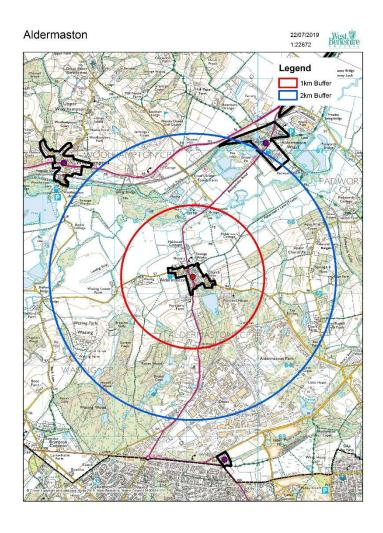
Mobile library service - Forsters

Place of worship – Parish Church of St Mary the Virgin, Church Rd.

Aldermaston Parish Council Children's Play Area

Connectivity and public transport links:

Superfast Broadband – OpenReach (FTTC)



Aldermaston Wharf

Key Services:

Village/ community hall – Padworth Village Hall, Padworth Ln. Access to employment opportunities – Protected Employment Area Beenham Industrial Area.

Other Services:

Convenience store – Aldermaston Service Station, Bath Rd.

Public house - The Butt Inn, Station Rd.

Mobile library service - Wharfside

Sports / recreation ground – Padworth Ln.

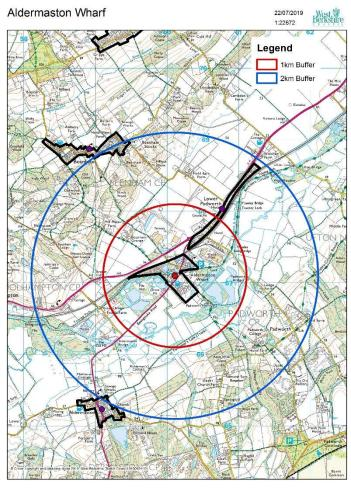
Children's play area – Padworth Ln.

Between Fallows Rd and A340.

Play group / nursery – Alder Bridge School Day Nursery, Mill Ln.

Connectivity and public transport links:

Railway station – Aldermaston Station, Station Rd. Superfast Broadband.



Ashmore Green

Key Services:

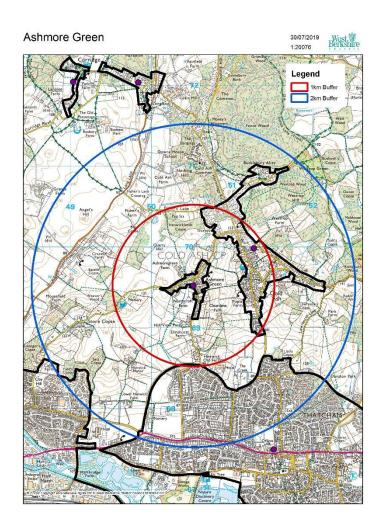
Post Office – Cold Ash Hill, Cold Ash School – Cold Ash St Marks Church of England Primary, Cold Ash Hill, Cold Ash Village / community hall – Acland Memorial Hall, Hermitage Rd, Cold Ash

Other Services:

Convenience store – Londis, Cold Ash Hill, Cold Ash
Public house – The Castle, Cold Ash Hill, Cold Ash
Mobile library service – None?
The Spotted Dog, Gladstone Ln, Cold Ash
Sports / recreation ground – Hermitage Rd, Cold Ash
Children's play area - Hermitage Rd, Cold Ash
Play group / nursery – Acland Hall, Hermitage Rd, Cold Ash
Place of worship – Parish Church of St Mark, Cold Ash Hill, Cold Ash

Connectivity and public transport links:

Community Transport Scheme – Volunteer Centre West Berkshire. Superfast Broadband.



Beenham

Key Services:

School – Beenham Primary School, Picklephythe Ln. Village / community hall – The Community Room, Back Ln. Beenham Victory Hall, Back Ln.

Other Services:

Public house – The Six Bells, Back Ln.

Mobile library services - Stoneyfield.

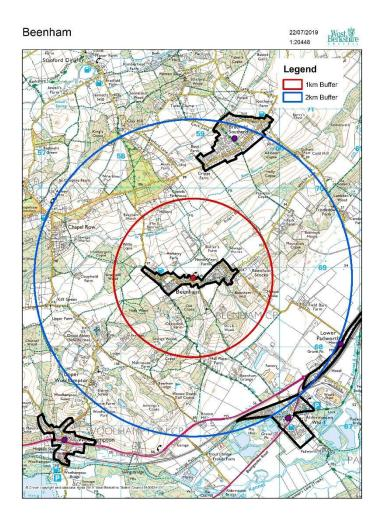
Sports / recreation ground – The Green, Back Ln.

Play group/ nursery – Beenham Pre-school, The Community Room, Back Ln.

Place of worship – St Mary's Church, Beenham.

Connectivity and public transport links:

Community Transport Scheme – Carebus Volunteer Group, Readibus, Chapel Row Community Service Group.



Boxford

Key Services:

Village / community hall – Boxford Village Hall, Rood Hill.

Other Services:

Public house – The Bell, Lambourn Rd.

Mobile library services - Southfields

Sport / recreation ground - Boxford Recreation, Rood Hill.

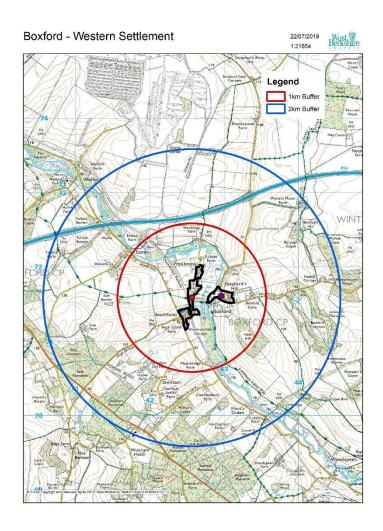
Children's Play area - Boxford Recreation, Rood Hill.

Place of worship – Parish Church of St Andrew's.

Connectivity and public transport links:

Bus service - Connect Service 4 Newbury – Lambourn (Monday-Saturday service / every two hours).

Community Transport Scheme – None?



Bradfield

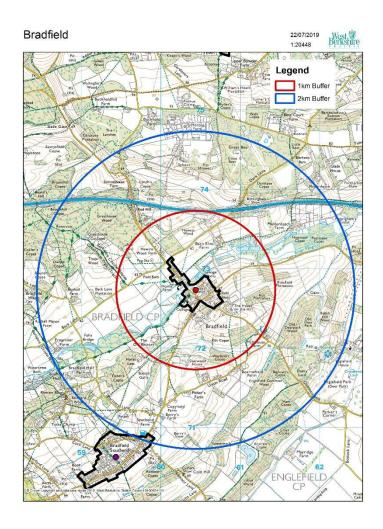
Other Services:

Indoor sports / leisure facility – Bradfield Sports Complex.

Connectivity and public transport links:

Community Transport Scheme – Carebus Volunteer Group, Standby Volunteer Group

Superfast Broadband



Bradfield Southend

Appendix 2 Review of Settlement Hierarchy Topic Paper Draft Audit of Services and Facilities by Settlement

Key Services:

Post Office - Village Stores, S End Rd.

School - Bradford Primary School, Cock Ln.

Village / community hall – Bradford Village Hall, S End Rd.

Other Services:

Convenience store – Bradfield Southend Village Stores, S End Rd.

Public house – The Queens Head, Southend Rd.

Mobile library service - Village Hall

Sports / recreation ground – Playing field, Cock Ln.

Bradfield Cricket Club, Heath Rd.

Children's play area – next to Village Stores on S End Rd.

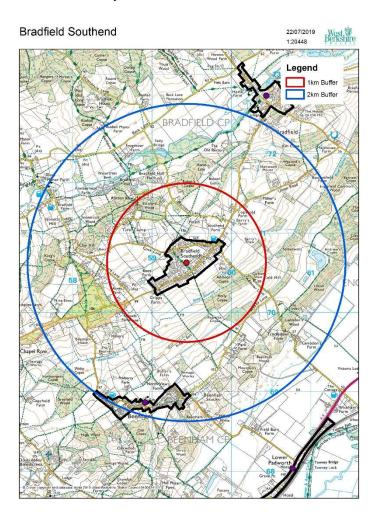
Play group / nursery – St Peters Pre-School, S End Rd.

The Village Montessori Nursery School, Cock La.

Place of worship – Saint Peter's Church, S End Rd.

Connectivity and public transport links:

Community Transport Scheme– Carebus Volunteer Group, Standby Volunteer Group



Brightwalton

Key Services:

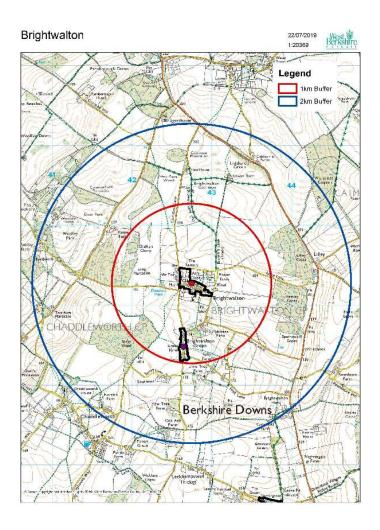
School – Brightwalton C of E Aided Primary School, Common Ln. Village / community hall – Brightwalton Village Hall, Common Ln.

Other Services:

Sports / recreation field – Common Ln.
Children's play area – Common Ln.
Play group / nursery – Brightwalton Preschool Nursery, The Village Hall.
Place of worship – All Saints C of E Church.

Connectivity and public transport links:

Community Transport Scheme – Handy Bus Superfast Broadband.



Brightwalton Green

Key Services:

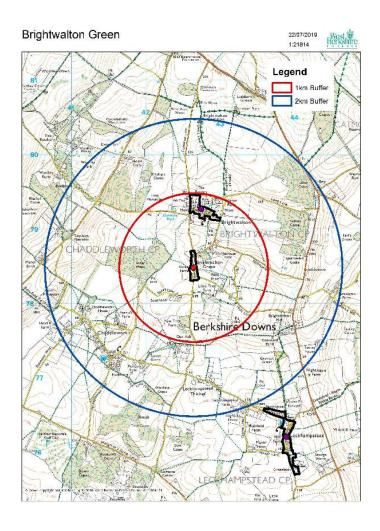
School - Brightwalton C of E Aided Primary, Common Ln, Brightwalton Village / community hall – Brightwalton Village Hall, Common Ln, Brightwalton

Other Services:

Sports / recreation field – Common Ln, Brightwalton Children's play area – Common Ln, Brightwalton Place of worship – All Saints C of E Church, Brightwalton

Connectivity and public transport links:

Community Transport Scheme – Handy Bus Superfast Broadband



Brimpton

Key Services:

School – Brimpton C of E Primary School, Brimpton Ln.

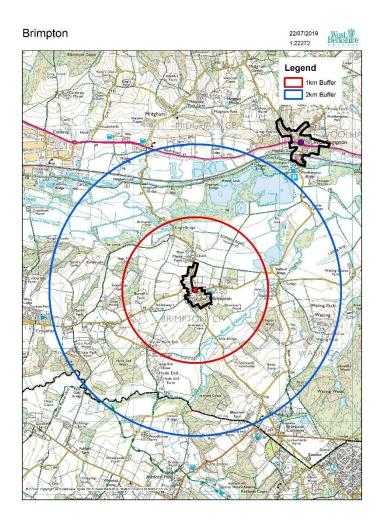
Village / community hall – Brimpton Village Hall, Crookham Common Rd

Other Services:

Public house – The Three Horseshoes, Brimpton Ln. Place of worship – St Peter's Church, Church Ln. Brimpton Baptist Church, Brimpton Rd.

Connectivity and public transport links:

Community Transport Scheme – Chapel Row Community Service Group Superfast Broadband



Burghfield Bridge

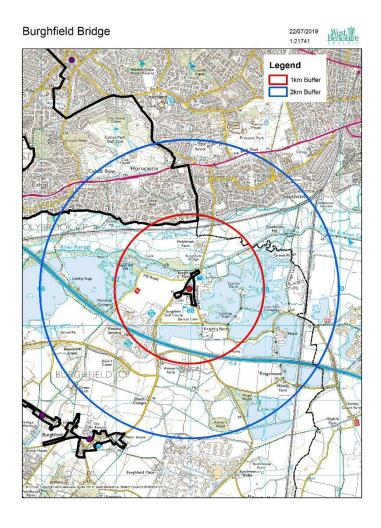
Other Services:

Public house – The Cunning Man, Burghfield Rd.

Connectivity and public transport links:

Bus service - Service lime 2 and 2a Central Reading – Mortimer (7 day service / more than hourly frequency).

Community Transport Scheme – Burghfield and Mortimer Handybus, Burghfield and Mortimer Volunteer Bureau



Burghfield Common

Key Services:

Post Office - Nisa Local, Recreation Rd.

School – Mrs Blands Infant School, Jordan's Ln.

Garland Junior School, Clayhill Rd.

The Willink School (secondary), School Ln.

Village / community hall – Burghfield Village Hall, Recreation Rd.

General medical practice – Burghfield Health Centre, Reading Rd.

Pharmacy – Burghfield Pharmacy, Reading Rd.

Other Services:

Dental surgery - Burghfield Dental Centre, Auclum Green, Tarragon Way.

Convenience store – Tesco Express, Reading Rd.

Convenience Store - Londis, Reading Rd.

Convenience Store - Nisa Local, Recreation Rd.

SPAR Euro Garages Pinewood, Reading Rd.

Co-op Food, Clayhill Rd.

Permanent Library – Burghfield Common Library, School Ln.

Mobile library service - Highfield Court, Tarragon Way; Blands Court, School Lane.

Sports / recreation ground – Burghfield Common Recreation Ground, Recreation Rd.

Children's play area - School Ln.

Indoor sports / leisure facility – Willink Leisure Centre, School Ln.

Play group / nursery – Mrs Williams' Preschool, Pinchcut.

Rainbow Montessori Nursery, Scout Hut, Holly Bush Ln.

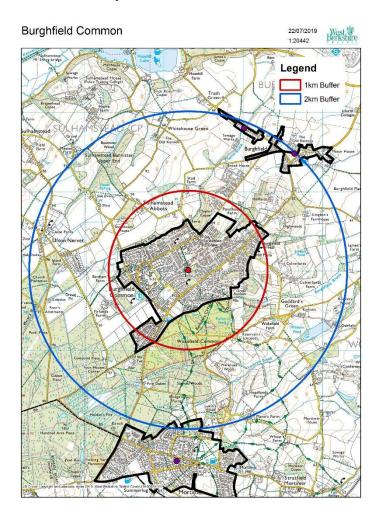
Place of worship – St Oswald's R C Church, Abbey Park.

Methodist Church, Reading Rd.

Connectivity and public transport links:

Bus service - Service lime 2 and 2a Central Reading – Mortimer (7 day service / more than hourly frequency).

Community Transport Scheme– Burghfield and Mortimer Handybus, Burghfield and Mortimer Volunteer Bureau



Burghfield Village

Key Services:

School – Burghfield St Mary's Primary School, Theale Rd Community Hall - St. Mary's Parish Centre (Church Hall)

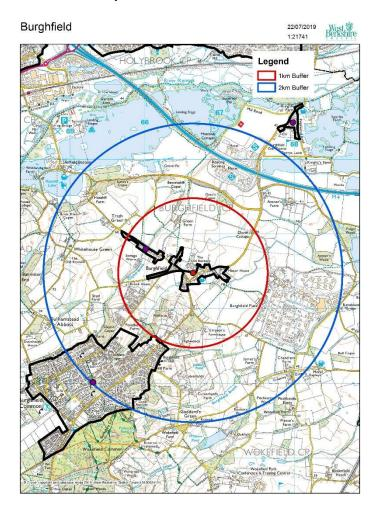
Other Services:

Public house – The Six Bells, Reading Rd
The Hatch Gate Inn, Reading Rd
Sports / recreation ground – Theale Rd
Children's play area – Theale Rd
Play group / nursery – Little Footprints Montessori Nursery, St Marys Parish Centre
Place of worship – St Mary's Church Burghfield, Church Ln

Connectivity and public transport links:

Bus service - Service lime 2 and 2a Central Reading – Mortimer (7 day service / more than hourly frequency)

Community Transport Scheme– Burghfield and Mortimer Handybus, Burghfield and Mortimer Volunteer Bureau



Chieveley

Key Services:

Post Office – High St.

School – Chieveley Primary School, School Rd.

Village / community hall - Chieveley Village Hall, High St.

General medical practice – The Downland Practice, East Ln.

Pharmacy - The Downland Practice, East Ln.

Other Services:

Convenience store – Londis, High St.

Public house – Ye Olde Red Lion, Green Ln.

Mobile library service – High St.

Sports / recreation ground – Chieveley Recreation Centre, High St.

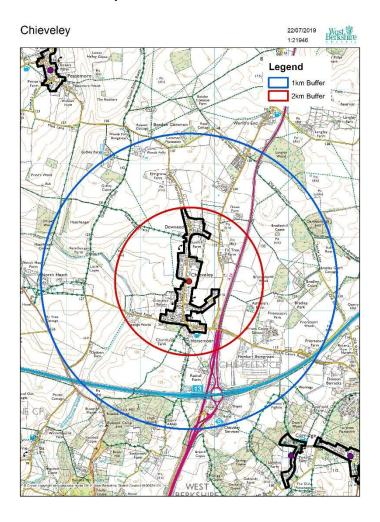
Play group / nursery – Chieveley Early Years Centre, School Rd.

Quackers Day Nursery and Pre-school, High St.

Place of worship – The Church of St Mary the Virgin, Church Ln.

Connectivity and public transport links:

Community Transport Scheme – Downland Volunteer Group Superfast Broadband



Cold Ash

Key Services:

Post Office - Londis, Cold Ash Hill.

School - Cold Ash St Marks Church of England Primary, Cold Ash Hill.

St Finians Catholic Primary School, The Ridge.

Village / community hall – Acland Memorial Hall, Hermitage Rd.

Other Services:

Convenience store - Londis, Cold Ash Hill.

Public house - The Castle, Cold Ash Hill.

The Spotted Dog, Gladstone Ln.

Mobile library service - Acland Hall.

Sports / recreation ground – Hermitage Rd.

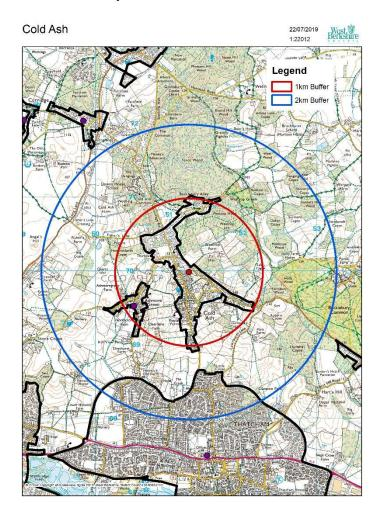
Children's play area - Hermitage Rd.

Play group / nursery –Acland Hall, Hermitage Rd.

Place of Worship - Parish Church of St Mark, Cold Ash Hill.

Connectivity and public transport links:

Community Transport Scheme – Thatcham Volunteer Bureau, Volunteer Centre West Berkshire.



Compton

Key Services:

Post Office – Village Stores, High St.

School – Compton C of E Primary School, School Rd.

The Downs School (secondary), Manor Cres.

Village / community hall - Compton Village Hall, Burrell Rd.

General medical practice – Downland Practice Compton, High St.

Pharmacy - Downland Practice Compton, High St.

Other Services:

Convenience store – Village Stores, High St.

Public house – The Foinavon, High St.

Mobile library service - Village Hall

Sports / recreation ground – Compton Recreation Ground, Burrell Rd.

Compton Cricket Club, Churn Rd.

Children's play area - School Rd.

Indoor sports / leisure facility – Downland Sports Centre, Manor Cres.

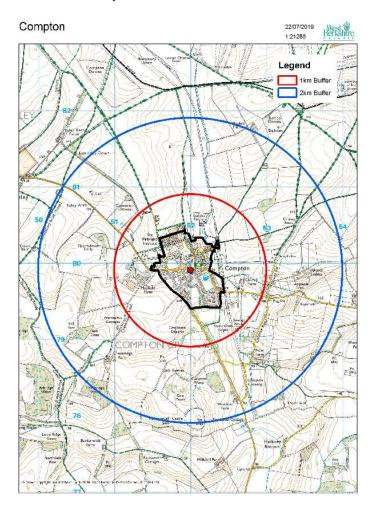
Play group / nursery – Compton Pre-school, Burrell Rd.

Place of worship – Parish Church of St Mary and St Nicholas Compton, Aldworth Rd.

Connectivity and public transport links:

Bus service - Connect Service 6 Newbury - The Ilsleys (Monday to Saturday / every two hours).

Community Transport Scheme – Downland Volunteer Group.



Curridge

Key Services:

School – Curridge Primary School, Curridge Rd.

Village / community hall – Curridge WI Hall, Curridge Rd

New Community Centre, Faircross, Hermitage

Access to employment opportunities - Protected Employment Area Red Shute Hill.

Other Services:

Convenience store – CostCutter, Faircross, Hermitage.

Public house – The Bunk Inn, Kiln Drive.

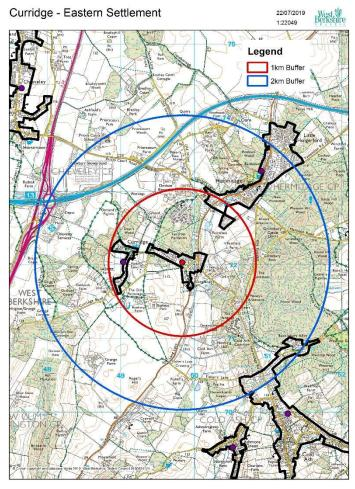
Mobile library service.

Sports / recreation ground – Curridge Playground, Curridge Rd.

Play group / nursery – Crabtree Pre-School, New Community Centre, Crabtree Ln, Hermitage.

Connectivity and public transport links:

Community Transport Scheme – Volunteer Centre West Berkshire Superfast Broadband



East Garston

Key Services:

Village / community hall – East Garston Social Club, Back St.

Other Services:

Public house – The Queens Arms, Newbury Rd.

Mobile library service – Village Hall.

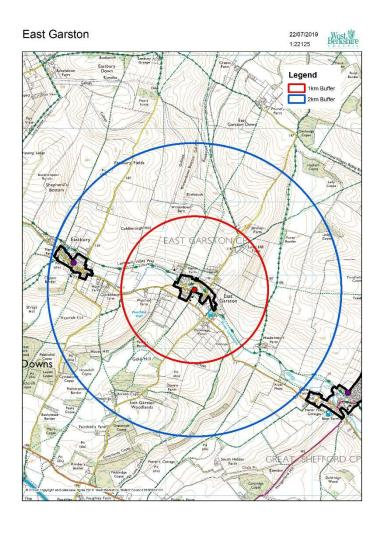
Sports / recreation ground – East Garston Park, Back St.

Place of worship – All Saints' Church, Station Rd.

East Garston Quakers, Back St.

Connectivity and public transport links:

Community Transport Scheme – Lambourn Volunteer Group. Superfast Broadband.



East IIsley

Key Services:

School – The Ilsleys Primary School, Church Ln.

Other Services:

Public house - Crown and Horns, High St.

Public House - The Swan, Fidlers Ln.

Mobile library service - Hildesley Court.

Sports / recreation ground – East Ilsley Recreation Ground and Millennium Green, High St.

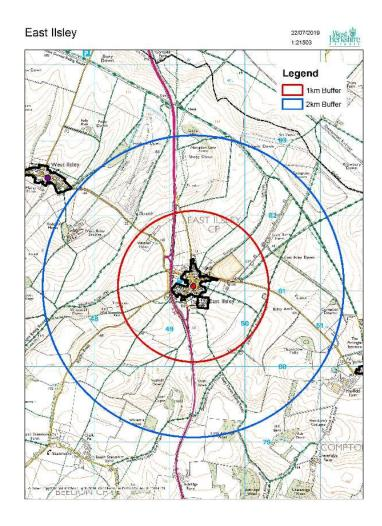
Place of worship – St Patrick's Catholic Church, Old Stanmore Rd.

St Mary's Church, Church Hill.

Connectivity and public transport links:

Bus service - Connect Services 6 and 6a Newbury -The IIsleys (Monday to Saturday service / every two hours).

Community Transport Scheme – Downland Volunteer Group.



Eastbury

Key Services:

Village / community hall – Village Hall, The Hermitage.

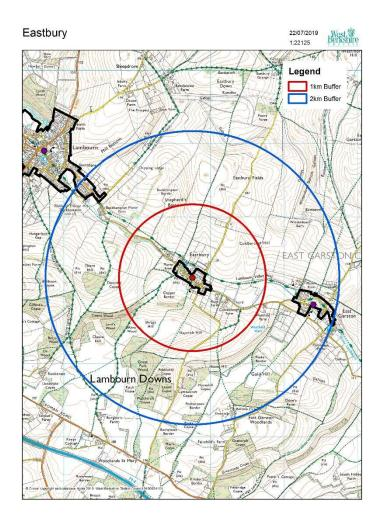
Other Services:

Public house - The Eastbury Plough, Newbury Rd.
Place of worship – St James the Greater C of E, Back St.

Connectivity and public transport links:

Bus service - Connect Service 4 Newbury - Lambourn (Monday to Saturday / every two hours).

Community Transport Scheme – Lambourn Volunteer Group, (Wantage Bus on Wednesdays)



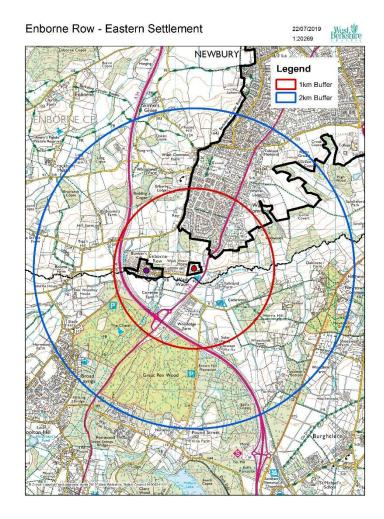
Enborne Row

Other Services:

Public house – The Woodpecker, Washwater.

Connectivity and public transport links:

Bus Service - Opposite Woodpecker pub - Service 7 & 7A Newbury-Andover Community Transport Scheme – None.



Great Shefford

Key Services:

Post Office – The Village Shop, The Mead.

School – Chaddleworth St Andrew's and Shefford C of E Federated Primary School Village / community hall – Great Shefford Village Hall, Station Rd.

Other Services:

Convenience store – The Village Shop (Spar), The Mead.

Brookside Filling Station (Best One), Wantage Rd.

Public House - The Swan Inn, Newbury Road

Mobile library service – Village Hall, Fettiplace, Primary School.

Sports / recreation ground – Spring Meadows Recreation Ground.

Children's play area – Play Park, Spring Meadows Recreation Ground.

Play group / nursery – Great Shefford Under Fives Pre-School, Village Hall, Station Rd.

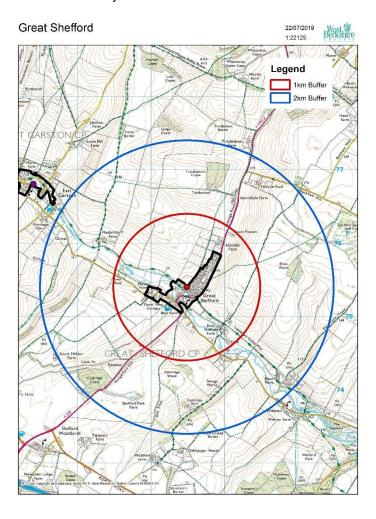
Place of worship -St. Mary's Church, Church St.

Connectivity and public transport links:

Bus service - Connect Service 4 Newbury – Lambourn (Monday to Saturday / every two hours).

Community Transport Scheme – Lambourn Volunteer Group.

Appendix 2 Review of Settlement Hierarchy Topic Paper Draft Audit of Services and Facilities by Settlement



Hampstead Norreys

Key Services:

School – Hampstead Norreys C of E Primary School, Newbury Hill.

Village / community hall - Hampstead Norreys Village Hall, Newbury Hill.

Other Services:

Convenience store - Hampstead Norreys Community Shop and Café, Manor Farm.

Public house – The White Hart, Church St.

Sports / recreation ground – The Dean Recreation Ground.

Children's play area - The Dean Recreation Ground.

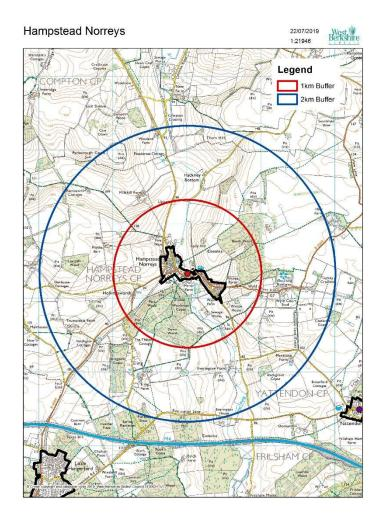
Place of worship – St Mary the Virgin, Church St.

Connectivity and public transport links:

Bus service - Connect Service 6 and 6a Newbury - The IIsleys (Monday to Saturday / every two hours).

Community Transport Scheme – Downland Volunteer Group.

Superfast Broadband.



Hermitage

Key Services:

Post Office - Londis, High St.

School - Hermitage Primary School, Hampstead Norreys Rd.

Village / community hall – Hermitage Village Hall, Pinewood Cres.

Access to employment opportunities - Protected Employment Area Red Shute Hill.

Other Services:

Convenience store - Londis, High St.

Public house – The White Horse, Newbury Rd.

Mobile library service - Village Hall, Acres of Fun

The Fox Inn, High St.

Children's play area – Hermitage Green.

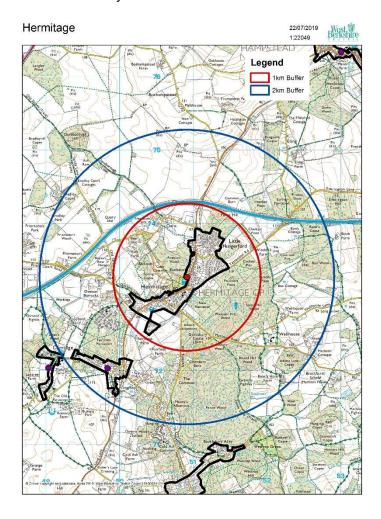
Play group / nursery – Hermitage Preschool, Village Hall, Pinewood Cres.

Place of Worship - Holy Trinity Church, Marlston Rd.

Connectivity and public transport links:

Bus service- Connect Service 6 and 6a Newbury -The IIsleys (Monday to Saturday / every two hours).

Community Transport Scheme – Downland Volunteer Group.



Hungerford

Key Services:

Co-op Food, High St.

Tesco Superstore, Everland Rd.

Ratnamss Newsagents, Charnham St.

Post Office - Whsmith, High St.

School – Hungerford Primary School, Fairview Rd.

John O'Gaunt School (secondary), Priory Rd.

Village / community hall – The Croft Field Centre, The Croft.

Hungerford Youth and Community Centre, Priory Rd.

Access to employment opportunities - Protected Employment Areas Station Rd,

Charnham Park and Smitham Bridge Rd.

General medical practice – Hungerford Surgery, The Croft.

Pharmacy – Boots, High St.

Other Services:

Convenience store – One Stop Community Stores Ltd, Fairview Rd.

Co-op Food Petrol Riverside, Charnham St.

Dental surgery – Church Lane Dental Practice Ltd, Church Ln.

Williams Dental Practice, High St.

A D P Dental Surgery, Fairview Rd.

Public house – The Downgate, Park St.

The Railway Tavern, Station Rd.

The Borough Arms, High St.

John O'Gaunt Inn, Bridge St.

Bear Hotel, Charnham St.

Permanent library – Hungerford Library, Church St.

Mobile library service – Day Centre, Ramsbury Drive; Lindley Lodge, Coldharbour

Rd; Bear Water, Charnham St.

Sports / recreation ground – Hungerford Triangle Fields, Bulpit Ln.

Children's play area - Hungerford Triangle Fields, Bulpit Ld.

Play Park, Ramsbury Drive.

Smitham Bridge Play Park, Marsh Ln.

Indoor sports / leisure facility – Hungerford Leisure Centre, Priory Rd.

Play group / nursery - Hungerford Nursery School, The Croft.

Little Rainbows . Charnham Park

Rainbows Childcare Ltd. Priory Rd

Place of worship -Hungerford Methodist Church, Bridge St.

St Lawrence's Church, Parsonage Ln.

Hungerford United Reformed Church, High St.

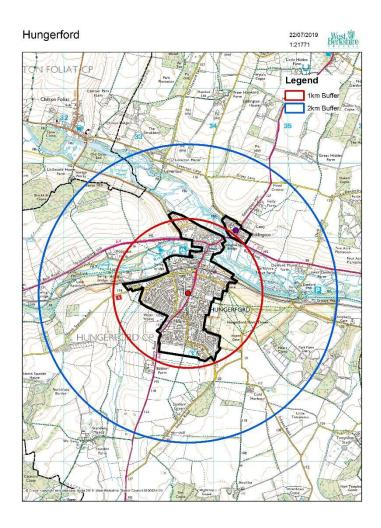
Our Lady of Lourdes Catholic Church, Priory Rd.

Connectivity and public transport links:

Railway station – Hungerford Station.

Bus service - Connect Service 3 Newbury - Hungerford (Monday to Saturday / every two hours).

Community Transport Scheme – Hungerford Chain Superfast Broadband.



Kintbury

Key Services:

Post Office - Kintbury Corner Store, High St.

School – Kintbury St Marys C of E Primary School, Gainsborough Ave.

Village / community hall – Kintbury Coronation Hall, Inkpen Rd.

Preston Hall, Gainsborough Ave.

Kintbury Jubilee Centre, Inkpen Rd.

General medical practice - Kintbury and Woolton Hill Surgery, Newbury St.

Other Services:

Convenience store – Kintbury Corner Store, High St.

Public house – Blue Ball, High St.

The Prince of Wales, Newbury St.

The Dundas Arms, Station Rd.

Mobile library services - Church St; Gainsborough Ave.

Sports / recreation ground – The Recreation Ground, Inkpen Rd.

Children's play area - Kintbury Jubilee Centre, Inkpen Rd.

Indoor sports / leisure facility – Kintbury Jubilee Centre, Inkpen Rd.

Play group / nursery – Kintbury Pre-school Playgroup, Preston Hall, Gainsborough Ave.

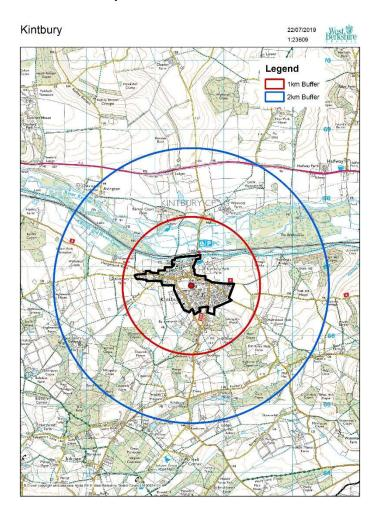
Place of worship – St Mary's Church, Church St.

Connectivity and public transport links:

Railway Station – Kintbury Train Station.

Bus service – Connect Service 3 Hungerford – Newbury (Monday to Saturday / every two hours).

Community Transport Scheme – Kintbury Volunteer Group



Lambourn

Key Services:

The Cooperative Food, High St.

Post Office - The Cooperative Food, High St.

School – Lambourn C of E Primary School.

Village / community hall – Lambourn Memorial Hall, Oxford St.

General medical practice – Lambourn Surgery, Bockhampton Rd.

Pharmacy – Graham Jones Pharmacy Ltd, The Broadway.

Other Services:

Convenience store – Lambourn Convenience Store, Market Pl.

McColl's, High St.

Dental surgery – Lambourn Valley Dental Practice, Market Place.

Public house – Wheelwright Arms, The Broadway.

The George, High St.

Permanent library – Lambourn Library, High St.

Sports / recreation ground – Lambourn Sports Club, Bockhampton Rd.

Lambourn Old Cricket Field, Upper Lambourn Rd.

Children's play area – Mill Ln.

Upper Lambourn Rd.

Indoor sports / leisure facility – The Lambourn Centre, Close End.

Place of worship – St Michael's and All Angels' Church, Markets Place.

Sacred Heart Church, Baydon Rd.

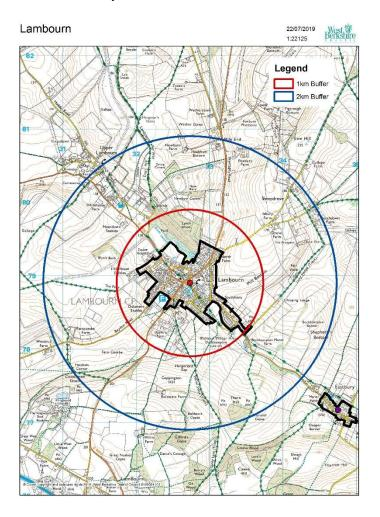
Employment – significant racehorse industry

Connectivity and public transport links:

Bus service – Connect Service 4 Newbury – Lambourn (Monday to Saturday / every two hours).

Connect Service 47 Lambourn – Swindon (Monday to Saturday / every two hours).

Community Transport Scheme – Lambourn Volunteer Group, "Wantage Bus" on Wednesdays.



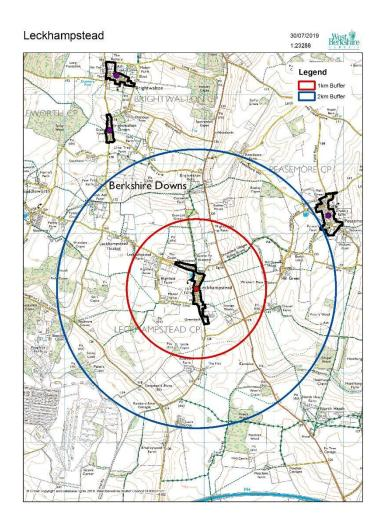
Leckhampstead

Other Services:

Sports / recreation ground - Shop Ln.
Children's play area - Shop Ln.
Mobile Library Service – Village Hall.
Convenience store – Saddleback Farm Shop
Place of worship – St James C of E Church, Shop Ln.

Connectivity and public transport links:

Community Transport Scheme – None? Superfast Broadband.



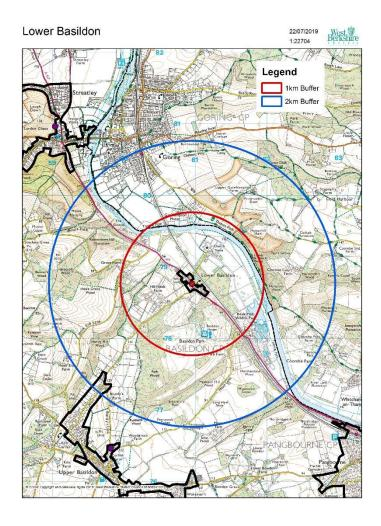
Lower Basildon

Other Services:

Convenience store – Basildon Filling Station, A329. Place of worship – St Bartholomew's Church, Church Ln.

Connectivity and public transport links:

Community Transport Scheme – Carebus Volunteer Group, Pangbourne and District Volunteer Centre Superfast Broadband.



Mortimer

Key Services:

Budgens Stores Ltd, Victoria Rd.

Post Office - Mortimer Common Post Office, Victoria Rd.

School - Mortimer St Johns C of E Infant School. The Street.

Village / community hall – St Johns Mortimer Village Hall, W End Rd.

Mortimer Community Centre, Mortimer Common.

General medical practice – Mortimer Surgery, Victoria Rd.

Pharmacy – Mortimer Pharmacy, Victoria Rd. Jhoots Pharmacy, W End Rd.

Other Services:

Convenience store – McColl's, W End Rd.

Public house – Turners Arms, W End Rd.

Victoria Arms, Victoria Rd.

The Horse and Groom, The Street.

Dental Surgery – Oaktree Dental Practice, W End Rd.

Permanent Library - Victoria Rd.

Mobile library service – Glenapp Grange, West End Rd.

Sports / recreation ground – Mortimer Fairground, The Street.

Alfred Palmer Memorial Field, W End Rd.

Children's play area - Mortimer Fairground, The Street.

Play group / nursery – Mortimer Pre-school, W End Rd.

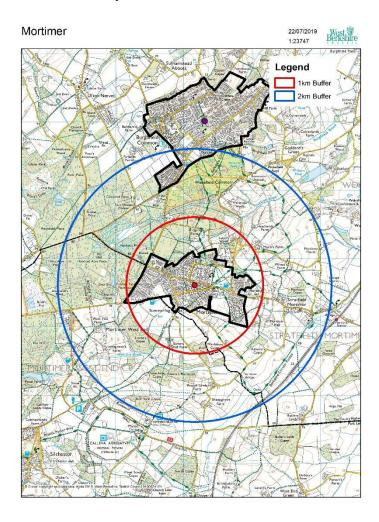
Place of worship – St John's Mortimer C of E Church, The Street.

Mortimer Methodist Church, W End Rd.

Connectivity and public transport links:

Bus service – Service Lime 2 and 2a Central Reading – Mortimer (7 day service / more than hourly frequency).

Community Transport Scheme – Burghfield and Mortimer Handybus, Burghfield and Mortimer Volunteer Bureau



Pangbourne

Key Services:

Co-op Food, The Square.

Post Office - Collins, Reading Rd.

School - Pangbourne Primary School, Kennedy Drive.

School -Whitchurch Primary School, Eastfield Lane, Whitchurch (just outside the 1km zone but used by families in Pangbourne-especially those in Thames avenue area)

Village / community hall – Dolphin Centre, Whitchurch Rd.

Pangbourne Village Hall, Station Rd.

Access to employment opportunities - Protected Employment Area Horseshoe Park.

General medical practice – The Boat House Surgery, Whitchurch Rd.

Pharmacy – Lloyds, The Square.

Other Services:

Convenience store – Londis, Reading Rd.

Garlands Organic, Reading Rd.

Co-op Food Petrol, Reading Rd.

Public house – The George Hotel, The Square.

The Cross Keys, Church Rd.

The Elephant Hotel, Church Rd.

The Swan at Pangbourne, Shooters Hill.

The Ferryboat, High St.

The Greyhound Inn, High St.

Dental surgery – Dentalcare Pangbourne, Reading Rd.

Woodborough House Dental Practice, Reading Rd.

High Street Dental Practice Pangbourne Ltd, High Street.

Permanent library – Pangbourne library, Reading Rd.

Sports / recreation ground – Pangbourne Recreation Ground, Thames Ave.

Children's play area - Pangbourne Recreation Ground, Thames Ave.

Children's Play area - Bourne Road

Play group / nursery – Pangbourne Valley Playgroup, Kennedy Drive.

Pangbourne Day Nursey, Reading Rd.

Place of worship – St Bernadette's Catholic Church, Horseshoe Rd.

St James the Less Church, Pangbourne Hill.

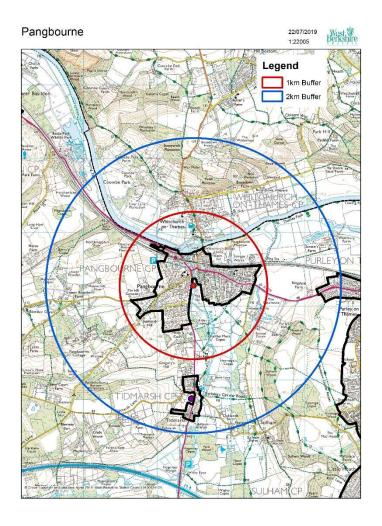
Mobile library and public transport links:

Train Station – Pangbourne Station, Shooters Hill.

Service 143 and BB3 Reading – Goring (Monday to Saturday / every two hours).

Community Transport Scheme– Carebus Volunteer Group, Pangbourne and District

Volunteer Centre



Key Services:

Village / community centre – Peasemore Village Hall, Field Rd.

Other Services:

Public house – The Fox at Peasemore, Hillgreen Ln.

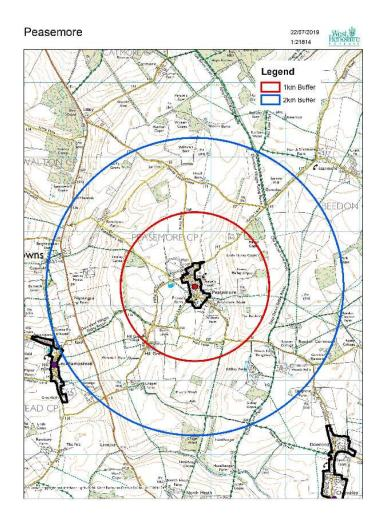
Sport / recreation ground – Peasemore Cricket Field, Hillgreen Ln.

Children's play area - Peasemore Cricket Field, Hillgreen Ln.

Place of worship – Peasemore St Barnabas Church, Prince's Ln.

Connectivity and Public Transport:

Community Transport Scheme – Downland Volunteer Service. Superfast Broadband.



Stockcross

Key Services:

Post Office – Stockcross Post Office, Ermin St. School – Stockcross C of E Primary School, Chapel Rd.

Village / community hall – Sutton Hall, Church Rd.

Other Services:

Convenience store - Stockcross Village Store Ltd, Ermin St.

Mobile library service - Village Hall

Sport / recreation ground – Ermin St.

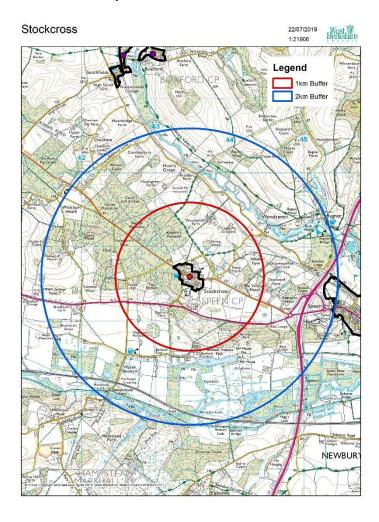
Children's play area – Ermin St.

Place of worship – St. John's Church, Church Rd.

Connectivity and Public Transport links:

Bus Service – Connect Service 4 Newbury – Lambourn (Monday to Saturday / every two hours).

Community Transport Scheme – Kintbury Volunteer Group, Volunteer Centre West Berkshire



Streatley

Key Services:

Post Office – High St, Goring.

School – Streatley C of E Voluntary Controlled School, The Coombe.

Village / community hall – Morrell Rooms, Church Lane, Streatley

Pharmacy – Lloyds, High St, Goring.

Other Services:

Convenience store – McColl's, High St, Goring.

Public House – The Bull at Streatley, Reading Rd.

The Swan at Streatley, Church Ln.

The Miller of Mansfield, High St, Goring.

The Catherine Wheel, Station Rd, Goring.

The John Barleycorn, Manor Rd, Goring.

Sports / recreation ground – Streatley Recreation Ground, Wallingford Rd.

Children's play area - Cleeve Court Playground, Wallingford Rd.

Play group / nursery – Streatley Hill Pre-school Group, Streatley Hill.

Place of worship – St Mary's Church, Church Ln.

St Thomas of Canterbury C of E Church, Manor Rd, Goring

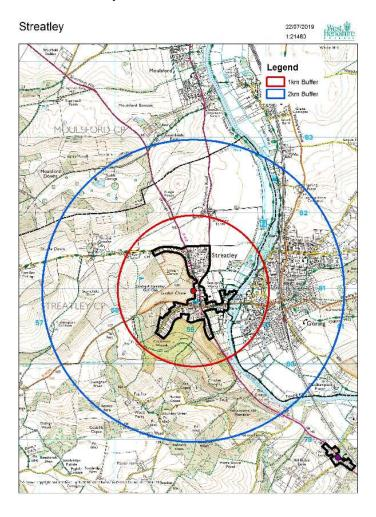
The Catholic Parish of Our Lady and St John, Ferry Ln, Goring.

Goring Free Church, High St, Goring.

Connectivity and public transport links:

Train station – Goring Station

Community Transport Scheme- Carebus Volunteer Group.



Tadley / Pamber Heath

Key Services:

The Co-operative Food, Franklin Ave.

Sainsbury's, Mulfords Hill.

Post Office - Mulfords Hill.

Bishopswood Rd.

School - Burnham Copse Primary School, Newchurch Rd.

Village / community hall – Tadley Community Centre, Newchurch Rd.

Access to employment opportunities – Protected Employment Areas Youngs Paices Hill, Aldermaston and Calleva Park Aldermaston.

General medical practice - Tadley Medical Partnership, Franklin Ave.

Pharmacy – Holmwood Health Centre, Franklin, Ave.

Sainsbury's Pharmacy.

Other Services:

Convenience store – Budgens, Aldermaston Rd.

Tadley Convenience Store, Bishopswood Rd.

Spar, Tadley Service Station, Mulfords Hill.

Bank / building society - Barclays Bank, Aldermaston Rd.

Lloyds Bank, Aldermaston Rd.

Public House – Fox and Hounds, Mulfords Hill.

Dental surgery – IDH Dental Holding, Franklin Ave.

Tadley Dental Care, Newchurch Rd.

Lee Dental Care, Millers Rd.

Permanent library - Tadley Library, Mulfords Hill.

Sports / recreation ground – Aldermaston Recreational Society, Paices Hill.

Tadley Common, Silchester Rd.

Recreation ground, Southdown Rd.

Children's play area – Kestrels Mead, Southdown Rd.

Play groups / nursery - Tiny Town Kindergarten, Mount Pleasant.

Place of worship – St Michaels R.C Church, Bishopswood Rd.

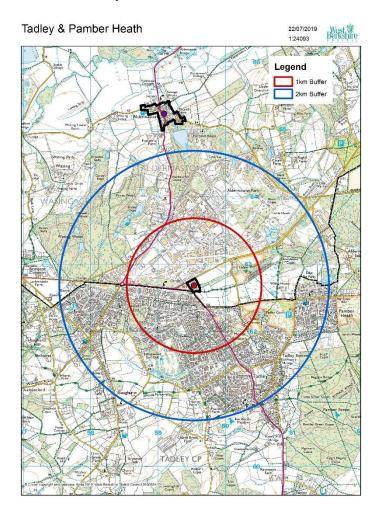
St Mary's Anglican Church, Newchurch Rd.

Tadley Common Methodist Church, Newchurch Rd.

The Salvation Army, Mullfords Hill.

Connectivity and public transport links:

Bus service – Lime 2a Central Reading – Mortimer (Aldermaston Rd, Tadley) (7 day service / more than hourly frequency).



Theale

Key Services:

Co-op Food, High St.

Convenience store – Premier, High Street.

Convenience store - One Stop, The Falcon, High St.

Post Office - Theale Post Office, High St.

Schools - Theale C of E Primary School, Church St.

Theale Green Community School (secondary), Church St.

Village / community hall – Theale Village Hall, Englefield Rd.

St Lukes Church Hall, Englefield Rd.

Access to employment opportunities – Protected Employment Areas Arlington /

Station Rd Theale and Sheffield Bottom Theale.

General medical practice – Theale Medical Centre, Englefield Rd.

Pharmacy – Theale Pharmacy, High St.

Other Services:

Public house - The Bull, High St.

The Falcon, High St.

The Crown Inn, Church St.

The Volunteer, Church St.

Permanent library – Theale Library, Church St.

Sports / recreation ground – Englefield Road Recreation Ground.

Children's play area - Station Rd.

Play group / nursery – Tigers at Theale Day Nursery, Church St.

Place of worship - Holy Trinity Church Theale, Church St.

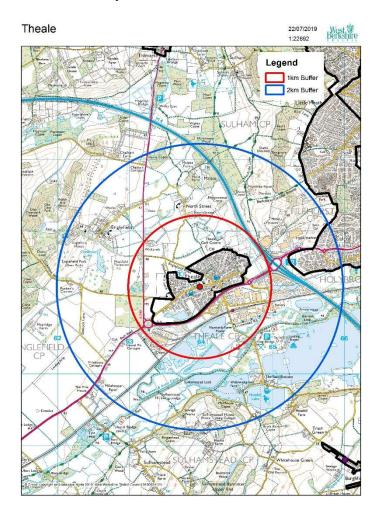
St Luke's R.C Church, The Old Rectory, Englefield Rd.

Connectivity and public transport links:

Train station – Theale Station, Station Rd.

Bus service – Jet Black 1 Reading – Thatcham – Newbury (7 day service / more than hourly frequency).

Community Transport Scheme – Carebus Volunteer Group, Standby Volunteer Group, Readibus.



Tidmarsh

Key Services:

Village / community hall – Tidmarsh Village Hall, The St.

Access to employment opportunities – Protected Employment Area Horseshoe Park Pangbourne.

Other Services:

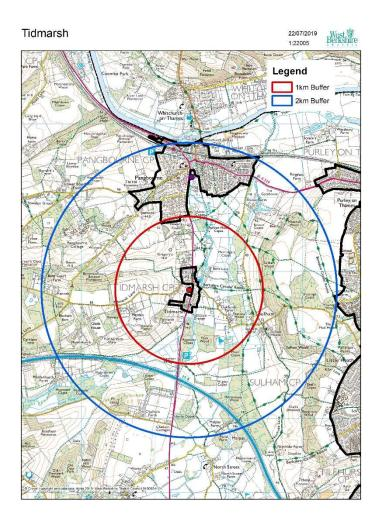
Public house – The Greyhound, The St.

Place of worship – St Laurence Church, Manor Farm Ln.

Connectivity and public transport links:

Train station – Pangbourne Station, Shooters Hill, Pangbourne.

Community Transport Scheme– Carebus Volunteer Group, Pangbourne and District Volunteer Centre.



Upper Basildon

Key Services:

School – Basildon C of E Primary School, School Ln.

Village / community hall – Basildon Community Hall, Bethdesa St.

Community hall - St. Stephen's Church for its social services.

Other Services:

Public house – The Red Lion, Aldworth Rd.

Mobile library service – St. Stephen's Church Car Park.

Sports / recreation ground – Bethdesa St.

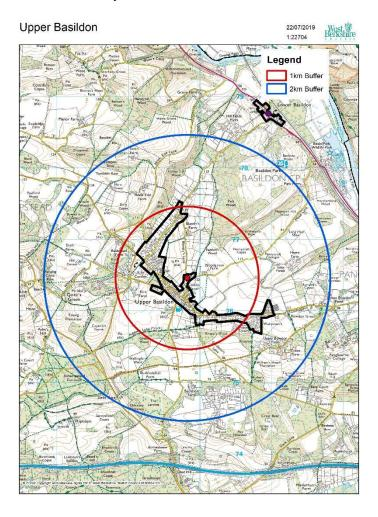
Children's play area - Bethdesa St.

Place of worship – St. Stephen's Parish Church of Basildon, Pangbourne Rd.

Connectivity and public transport links:

Bus service - Service 143 Reading – Upper Basildon / Goring (Monday to Saturday service / every two hours).

Community Transport Scheme– Carebus Volunteer Group, Pangbourne and District Volunteer Centre.



Upper Bucklebury

Key Services:

School - Bucklebury C of E Primary School, Blacklands Rd.

Village / community hall – Bucklebury Memorial Hall, Broad Ln.

Access to employment opportunities – Protected Employment Area Colthrop Estate Thatcham.

Other Services:

Convenience store - Peach's Stores, Broad Ln.

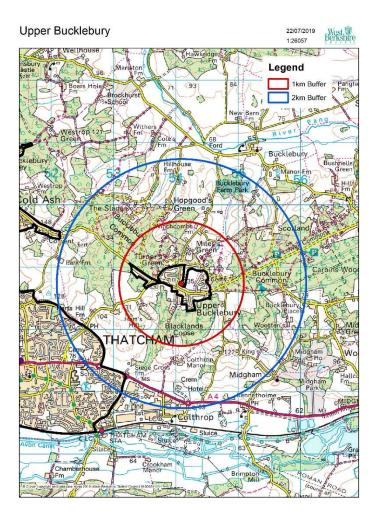
Public house - Cottage Inn, Broad Ln.

Mobile library service – All Saint's Church.

Sports / recreation ground – Bucklebury Recreation Ground, Broad Ln.

Connectivity and public transport links:

Community Transport Scheme— Carebus Volunteer Group, Chapel Row Community Service Group, Bucklebury Community Bus.



West IIsley

Key Services:

Village / community hall – West Ilsley Village Hall, Main St.

Other Services:

Public house - The Harrow, Main St.

Sports / recreation ground – Cricket Club, Copperage Rd.

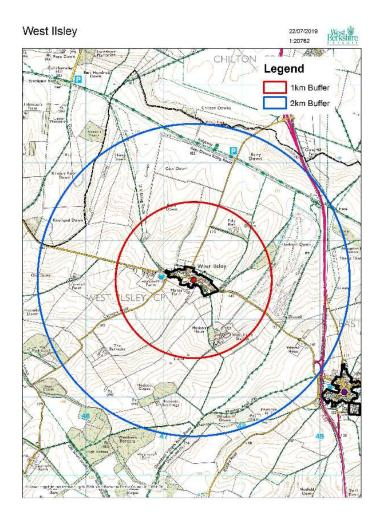
Children's Play area - Cricket Club, Copperage Rd.

Place of worship - All Saints Church, Main St.

Connectivity and public transport links:

Bus service - Connect Service 6 and 6a Newbury – The IIsleys (Monday to Saturday / every two hours).

Community Transport Scheme – Downland Volunteer Group Superfast Broadband



Wickham

Key Services:

School – Welford and Wickham C of E Primary School, Welford Rd. Village / community hall – Wickham Village Hall, Welford Rd.

Other Services:

Public house – Five Bells, Baydon Rd.

Mobile library service - Primary School.

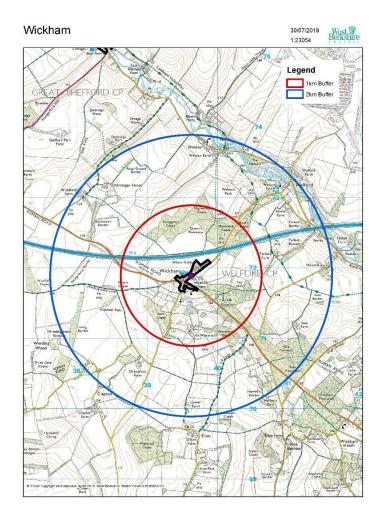
Sports / recreation ground – Multi-use games area, Welford Rd.

Children's play area - Multi-use games area, Welford Rd.

Connectivity and public transport links:

Bus service – Connect Service 4 Newbury – Lambourn (Monday to Saturday / every two hours).

Community Transport Scheme – Kintbury Volunteer Group, Lambourn Volunteer Group



Woolhampton

Key Services:

School – Woolhampton C of E Primary School.

Village / community hall – Woolhampton Village Hall, Bath Rd.

Other Services:

Convenience store - The Village Shop Woolhampton, Bath Rd.

BP Shop and Drive, Bath Rd.

Public house – The Angel, Bath Rd.

The Rowbarge, Station Rd.

Mobile library service – Water Mill Crt.

Place of worship – St Peter's Church, Woolhampton Hill.

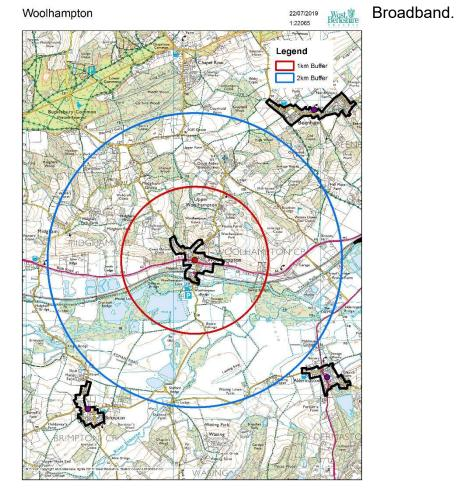
Connectivity and public transport links:

Train station – Midgham Station, Station Rd.

Bus service – Jet Black 1 Reading – Thatcham – Newbury (7 day service / more than hourly frequency).

Community Transport Scheme – Chapel Row Community Service Group, Thatcham Volunteer Bureau, Readibus, Volunteer Centre West Berkshire.

Superfast



Appendix 2 Review of Settlement Hierarchy Topic Paper Draft Audit of Services and Facilities by Settlement

Yattendon

Key Services:

Post Office – Yattendon Post Office, The Square. School – Yattendon C of E Primary School, Yattendon Ln. Village / community hall – Yattendon Village Hall, Yattendon Rd.

Other Services:

Convenience store – Yattendon Village Stores, The Square.

Public house – The Royal Oak, The Square.

Sports / recreation ground – Cricket Ground, Church Ln.

Place of worship – St Peter and St Paul, The Rectory, Yattendon Ln.

Connectivity and public transport links:

Community Transport Scheme– Carebus Volunteer Group. Superfast Broadband.

